cfpo@noc.ac.uk medin.org.uk @MEDIN_marine

An introduction to



the hub for UK marine data

Dr Clare Postlethwaite



1

Maritime &

Agency

Coastguard









Scotland

National

ceanogi

ntre



既

Natural

Environment

Research Council



Department for Energy Security & Net Zero

XX.





The Scottis

Government





JNCC

(H)) UK Hydrographic Office Welsh Government



Llywodraeth Cymru



What is MEDIN?

Long-term, open partnership Funded by 16 sponsors Hosted at the National Oceanography Centre National framework for managing UK marine data

Group of organisations, tools and resources that make it easier to share UK marine data



Established 2008



23

Maritime &

Coastquard

Agency













Ϋ́́

Environment

Research Council



OceanWise








Welsh Governmen

3 UK Hydrographic Office



MEDIN resources open to all

A single place to find and access UK marine data



PORTAL



A metadata standard and suite of data guidelines



Standard

Community derived and supported



What is the scope of MEDIN?

Marine environmental data and information Met ocean Oceanography Fisheries Species and habitats Historic environment Bathymetry Seabed and subseabed geology and geophysics



Predominantly UK territorial waters Also some on a global scale



Officially launch the new MEDIN Business Plan





Business Plan 2024-2029

Measure once, use many times

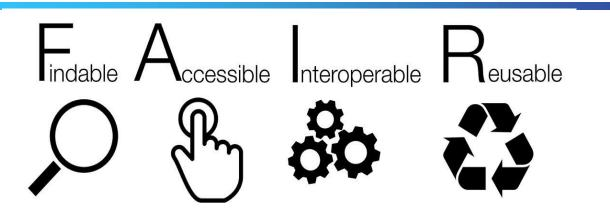
Authors: Clare F Postlethwaite, Rohan Allen, Chelsea Bradbury, Graeme Duncan, Gaynor Evans, Laura Hanley, Laura Hewson, Dan Lear, Kieran Millard, Charlotte Miskin-Hymas, Roseanna Wright





https://medin.org.uk/sites/medin/files/documents/Business Plan 2024 2029 final.pdf


Our vision and three strategic goals



We deliver our vision for all of the UK marine community



We deliver the technical infrastructure to ensure UK's marine data are FAIR



We foster an open and constructive data management culture







- Robust, mature marine data infrastructure
- Ongoing support and training
- UK hub for marine data
- Agility to respond to challenges and opportunities

We will seek funding to develop our services

- Provide direct access to marine data
- Incorporate non-spatial marine data
- Convening experts and proactively publishing position papers
- Support new UK data flows to international & interdisciplinary systems



- Robust, mature marine data infrastructure
- Ongoing support and training
- UK hub for marine data
- Agility to respond to challenges and opport

We will seek funding to develop o

- Provide direct access to marine data
- Incorporate non-spatial marine data
- Convening experts and proactively publishi
- Support new UK data flows to international





- Robust, mature marine data infrastructure
- Ongoing support and training
- UK hub for marine data
- Agility to respond to challenges and opport Non-spatial social science

We will seek funding to develop o

- Provide direct access to marine data
- Incorporate non-spatial marine data
- Convening experts and proactively publishi
- Support new UK data flows to international

e.g. on-spatial social science Species traits DNA sequences Histology

Share new data

Mathematical models



- Robust, mature marine data infrastructure
- Ongoing support and training
- UK hub for marine data
- Agility to respond to challenges and opport

We will seek funding to develop o

- Provide direct access to marine data
- Incorporate non-spatial marine data
- Convening experts and proactively publishing position papers
- Support new UK data flows to international
 & interdisciplinary systems

Position papers

In response to e.g.

UK GEOSPATIAL STRATEGY 2030

UNLOCKING THE POWER OF LOCATION

We are the leading voice in UK marine data management across governmental and nongovernmental sectors

MEDIN Partners – currently 60 organisations ...



.. helping to deliver MEDIN's vision





Summary



MEDIN is the hub for UK marine data

Supports UK input to international hubs Google Dataset Search, Ocean InfoHub etc

Launched our ambitious Business Plan

Open invitation

- to join the network
- follow our social media
 @MEDIN_marine
- Subscribe to Marine Data News https://medin.org.uk/news